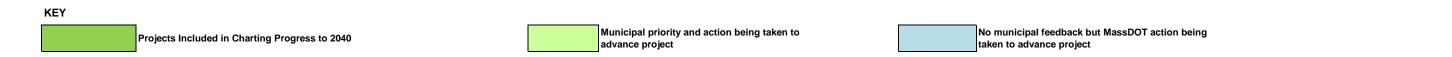
Scenario 1 - Staff Proposal of Projects and Programs to be Modeled in the Draft LRTP

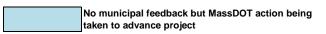
			Scotlatio i Sta	<u> </u>				<u> </u>								
Proponent(s)	TIP ID	LRTP Evaluation	Project Name	Current Cost	Investment Category	LRTP FFY Timel (Projects in	band		LRTP FFYs 2025-29 Timeband		′s 2030-34 band	LRTP FFYs 2035-40 Timeband		MPO Funding	Other Funding (Non-MPO Funds)	Total Funding
						Current	Proposed	Current	Proposed	Current	Proposed	Current	Proposed			
Somerville and Medford	1570		Green Line Extension to College Avenue with Union Square Spur	\$49,131,200	МІ	\$49,131,200	\$49,131,200							\$49,131,200		\$49,131,200
Boston	606476	9	Roadway, Ceiling & Wall Reconstruction, New Jet Fans, and other Control Systems in Sumner Tunnel	\$126,544,931	МІ	\$22,115,687	\$22,115,687							\$22,115,687	\$104,429,244	\$126,544,931
Boston	606226	13	Reconstruction of Rutherford Avenue, from City Square to Sullivan Square	\$152,000,000	МІ	\$111,685,278	\$111,685,278		\$31,735,792					\$143,421,070	\$8,578,930	\$152,000,000
Newton and Needham	606635	14	Reconstruction of Highland Avenue, Needham Street & Charles River Bridge, from Webster Street to Route 9	\$29,601,436	MI	\$17,405,937	\$17,405,937							\$17,405,937		\$17,405,937
Walpole	602261		Reconstruction on Route 1A (Main St.)	\$19,906,002	cs	\$19,906,002	\$19,906,002							\$19,906,002		\$19,906,002
Woburn	604996	7	Bridge Replacement, New Boston St. over MBTA	\$15,482,660	МІ	\$15,482,660	\$15,482,660							\$15,482,660		\$15,482,660
Natick	605313	13	Bridge Replacement, Route 27 (North Main St.) over Route 9 (Worcester St.) and Interchange Improvements	\$25,897,370	MI				\$31,508,110					\$31,508,110		\$31,508,110
Lexington	604619	14	Route 4/225 (Bedford Street) and Hartwell Avenue	\$30,557,000	МІ						\$48,922,700			\$48,922,700		\$48,922,700
Framingham	606109	12	Intersection Improvements at Route 126 & Route 135/MBTA & CSX Railroad	\$115,000,000	МІ						\$165,264,400		\$18,854,300	\$184,118,700		\$184,118,700
Somerville	607981	14	McGrath Boulevard	\$66,170,710	МІ				\$76,091,250		\$10,984,800			\$87,076,050		\$87,076,050
Bellingham	604862	10	Ramp Reconstruction and Relocation on I-495 at Route 126	\$22,000,000	МІ								\$42,853,800	\$42,853,800		\$42,853,800
Beverly	607727	7	Interchange Reconstruction at Route 128/Exit 19 at Brimbal Avenue	\$23,000,000	МІ								\$44,801,700	\$44,801,700		\$44,801,700
Boston	608807	10	Cypher Street Extension (estimated cost)	\$9,700,000	МІ								\$18,894,600	\$18,894,600		\$18,894,600
Lynn	609246	14	Reconstruction of Western Avenue (Route 107)	\$36,205,000	MI/CS				\$44,048,918					\$44,048,918		\$44,048,918
Newton	609288	14	Traffic Signal and Safety Improvements at Interchange 17	\$14,000,000	МІ								\$27,270,600	\$27,270,600		\$27,270,600
Salem	5399	11	Reconstruction of Bridge Street	\$24,810,210	МІ								\$48,327,800	\$48,327,800		\$48,327,800
Saugus	601513	10	Interchange Reconstruction at Walnut Street and Route 1 (Phase II)	\$19,851,100	МІ								\$38,142,100	\$38,142,100		\$38,142,100
Woburn	Pre- PRC	9	Bridge Replacement, Washington Street over I-95	\$12,200,000	МІ								\$23,764,386	\$23,764,386		\$23,764,386
Regionwide	N/A		Complete Streets Program		cs	\$229,652,050	\$229,652,050		\$275,076,124		\$337,757,852		\$453,978,581	\$1,296,464,607		\$1,296,464,607
Regionwide	N/A		Bike/Ped Program		B/P	\$20,825,555	\$20,825,555		\$30,564,014		\$37,528,650		\$50,442,065	\$139,360,284		\$139,360,284
Regionwide	N/A		Intersection Improvement Program		INT	\$58,867,483	\$58,867,483		\$79,466,436		\$97,574,491		\$131,149,368	\$367,057,778		\$367,057,778
Regionwide	N/A		Community Transportation/Parking/Clean Air Mobility Program		CT/PK/CA	\$8,000,000	\$8,000,000		\$12,225,606		\$15,011,460		\$20,176,826	\$55,413,892		\$55,413,892
Regionwide	N/A		Transit Modernization Program		ТМ				\$30,564,014		\$37,528,650		\$50,442,065	\$118,534,729		\$118,534,729



Scenario 1 - Staff Proposal of Projects and Programs to be Modeled in the Draft LRTP

Proponent(s)	TIP ID	LRTP Evaluation	Project Name	_	Investment Category	LRTP FF	rs 2020-24 eband n Draft TIP)	LRTP FF	Ys 2025-29 eband	LRTP FF	/s 2030-34 eband		35-40 Timeband	MPO Funding	Other Funding (Non-MPO Funds)	Total Funding
						Current	Proposed	Current	Proposed	Current	Proposed	Current	Proposed			
Unprogrammed Programmed Programme	ojects															
Everett	Pre- PRC	16	Sweetser Circle (Route 16 and Route 99) (estimated cost)	\$22,000,000	MI											
Arlington/ Cambridge	Pre- PRC	14	Routes 2A/16 (estimated cost)	\$14,000,000	MI											
Canton/Dedham/ Norwood	87790	13	Interchange Improvements at I-93/I-95 and Widening	\$202,205,994	MI											
Woburn/Reading/ Stoneham/ Wakefield	605605	13	I-93/I-95 Interchange	\$276,708,768	МІ											
Concord	602091	9	Improvements and Upgrades to Concord Rotary	\$103,931,250	MI											
Boston	Pre- PRC	8	New Summer Street North/South Connector to Northern Avenue/Haul Road/Drydock Avenue (estimated cost)	\$9,700,000	MI											
Malden/Revere/ Saugus	605012	15	Widening of Route 1	\$172,500,000	MI											
Peabody	604638	9	Route 128 Improvements	\$24,031,400	МІ											
Hudson/ Marlborough	603345	7	I-290/I-495 Reconstruction and Bridge Replacement	\$125,000,000	МІ											
Everett			Silver Line to Everett		МІ											
Somerville/ Medford			Green Line to Route 16		МІ											
Regionwide			Rail Vision Implementation		МІ											
Boston			Red Line/Blue Line Connector		МІ											
			Total Available Regional Highway Target Funds				\$533,165,850		\$611,280,276		\$750,573,005		\$1,008,841,291	\$2,903,860,422		
			Total Programmed Regional Highway Target Funds				\$533,165,850		\$611,280,264		\$750,573,003		\$969,098,191	\$2,864,117,308		
			Regional Highway Target Funds Available				\$0		\$12		\$2		\$39,743,100	\$39,743,114		
			Percentage of Funding Allocated				100%		100%		100%		96%	99%		
			Major Infrastructure				\$215,820,762		\$183,384,070		\$225,171,900		\$262,909,286	\$887,286,018		
			Complete Streets				\$215,620,762		\$275,076,124		\$337,757,852		\$453,978,581			
			Bicycle and Pedestrian				\$20,825,555		\$30,564,014		\$37,528,650		\$50,442,065			
			Intersection Improvement Program				\$58,867,483		\$79,466,436		\$97,574,491		\$131,149,368	\$367,057,778		
			Community Transportation			-	\$8,000,000		\$12,225,606		\$15,011,460		\$20,176,826	\$55,413,892		
			Transit Modernization				\$0		\$30,564,014		\$37,528,650		\$50,442,065	\$118,534,729		
			Unallocated Funds				\$0		\$0		\$0		\$39,743,100			
			Total	1			\$533,165,850		\$611,280,264		\$750,573,003	1	\$1,008,841,291	\$2,903,860,408		
			% Major Infrastructure				40%		30%		30%		26%	31%		
			% Complete Streets				43%		45%		45%		45%	45%		
			% Bicycle and Pedestrian				4%		5%		5%		5%	5%		
			% Intersection Improvement Program				11%		13%		13%		13%	13%		
			% Community Transportation % Transit Modernization				2% 0%		2% 5%		2%		2% 5%	2% 4%		
			% Iransit Modernization % Unallocated Funds				0%		0%		5% 0%		5% 4%	4% 1%		
			% Onanocated Funds % Total				100%		100%		100%		100%	100%		
				II.			1					1				





Scenario 2 - Impact When Including Canton Interchange

Proponent(s)	TIP ID	LRTP Evaluation	Project Name	Current Cost	Investment Category	LRTP FFY Timel (Projects in	band	LRTP FFYs 2025-29 Timeband		LRTP FFYs 2030-34 Timeband		LRTP FFYs 2035-40 Timeband		MPO Funding	Other Funding (Non-MPO Funds)	Total Funding
						Current	Proposed	Current	Proposed	Current	Proposed	Current	Proposed			
Somerville and Medford	1570		Green Line Extension to College Avenue with Union Square Spur	\$49,131,200	МІ	\$49,131,200	\$49,131,200							\$49,131,200		\$49,131,200
Boston	606476	9	Roadway, Ceiling & Wall Reconstruction, New Jet Fans, and other Control Systems in Sumner Tunnel	\$126,544,931	MI	\$22,115,687	\$22,115,687							\$22,115,687	\$104,429,244	\$126,544,931
Boston	606226	13	Reconstruction of Rutherford Avenue, from City Square to Sullivan Square	\$152,000,000	МІ	\$111,685,278	\$111,685,278		\$31,735,792					\$143,421,070	\$8,578,930	\$152,000,000
Newton and Needham	606635	14	Reconstruction of Highland Avenue, Needham Street & Charles River Bridge, from Webster Street to Route 9	\$29,601,436	МІ	\$17,405,937	\$17,405,937							\$17,405,937		\$17,405,937
Walpole	602261		Reconstruction on Route 1A (Main St.)	\$19,906,002	cs	\$19,906,002	\$19,906,002							\$19,906,002		\$19,906,002
Woburn	604996	7	Bridge Replacement, New Boston St. over MBTA	\$15,482,660	МІ	\$15,482,660	\$15,482,660							\$15,482,660		\$15,482,660
Lynn	609246	14	Reconstruction of Western Avenue (Route 107)	\$36,205,000	МІ				\$44,048,918					\$44,048,918		\$44,048,918
Natick	605313	13	Bridge Replacement, Route 27 (North Main St.) over Route 9 (Worcester St.) and Interchange Improvements	\$25,897,370	МІ				\$31,508,110					\$31,508,110		\$31,508,110
Lexington	604619	14	Route 4/225 (Bedford Street) and Hartwell Avenue	\$30,557,000	МІ						\$48,922,700			\$48,922,700		\$48,922,700
Framingham	606109	12	Intersection Improvements at Route 126 & Route 135/MBTA & CSX Railroad	\$115,000,000	MI						\$165,264,400		\$18,854,300	\$184,118,700		\$184,118,700
Somerville	607981	14	McGrath Boulevard	\$66,170,710	МІ				\$76,091,250		\$10,984,800			\$87,076,050		\$87,076,050
Canton, Dedham, Norwood	87790	13	Interchange Improvements at I-93/I-95 Widening	\$202,206,000	МІ								\$393,877,150	\$393,877,150		\$393,877,150
Regionwide	N/A		Complete Streets Program		cs	\$229,652,050	\$229,652,050		\$275,076,124		\$337,757,852		\$343,899,517	\$1,186,385,543		\$1,186,385,543
Regionwide	N/A		Bike/Ped Program		B/P	\$20,825,555	\$20,825,555		\$30,564,014		\$37,528,650		\$50,442,065	\$139,360,284		\$139,360,284
Regionwide	N/A		Intersection Improvement Program		INT	\$58,867,483	\$58,867,483		\$79,466,436		\$97,574,491		\$131,149,368	\$367,057,778		\$367,057,778
Regionwide	N/A		Community Transportation/Parking/Clean Air Mobility Program		CT/PK/CA	\$8,000,000	\$8,000,000		\$12,225,606		\$15,011,460		\$20,176,826	\$55,413,892		\$55,413,892
Regionwide	N/A		Transit Modernization Program		ТМ				\$30,564,014		\$37,528,650		\$50,442,065	\$118,534,729		\$118,534,729

	 				-
Total Available Regional Highway Target Funds	\$533,165,850	\$611,280,276	\$750,573,005	\$1,008,841,291	\$2,903,860,422
Total Programmed Regional Highway Target Funds	\$533,165,850	\$611,280,264	\$750,573,003	\$1,008,841,291	\$2,903,860,408
Regional Highway Target Funds Available	\$0	\$12	\$2	\$0	\$14
Percentage of Funding Allocated	100%	100%	100%	100%	100%
			<u> </u>		
Major Infrastructure	\$215,820,762	\$183,384,070	\$225,171,900	\$412,731,450	\$1,037,108,182
Complete Streets	\$229,652,050	\$275,076,124	\$337,757,852	\$343,899,517	\$1,186,385,543
Bicycle and Pedestrian	\$20,825,555	\$30,564,014	\$37,528,650	\$50,442,065	\$139,360,284
Intersection Improvement Program	\$58,867,483	\$79,466,436	\$97,574,491	\$131,149,368	\$367,057,778
Community Transportation	\$8,000,000	\$12,225,606	\$15,011,460	\$20,176,826	\$55,413,892
Transit Modernization	\$0	\$30,564,014	\$37,528,650	\$50,442,065	\$118,534,729
Unallocated Funds	\$0	\$0	\$0	\$0	\$0
Total	\$533,165,850	\$611,280,264	\$750,573,003	\$1,008,841,291	\$2,903,860,408
% Major Infrastructure	40%	30%	30%	41%	36%
% Complete Streets	43%	45%	45%	34%	41%
% Bicycle and Pedestrian	4%	5%	5%	5%	5%
% Intersection Improvement Program	11%	13%	13%	13%	13%
% Community Transportation	2%	2%	2%	2%	2%
% Transit Modernization	0%	5%	5%	5%	4%
% Unallocated Funds	0%	0%	0%	0%	0%
% Total	100%	100%	100%	100%	100%



Projects Included in Charting Progress to 2040
Municipal priority and action being taken to advance project
No municipal feedback but MassDOT action being taken to advance project

Scenario 3 - Impact When Including Multiple Interchanges

Proponent(s)	TIP ID	LRTP Evaluation	Project Name	Current Cost	Investment Category	LRTP FFY Time (Projects ir	band		Ys 2025-29 eband		Ys 2030-34 eband	LRTP FFYs 20	35-40 Timeband	MPO Funding	Other Funding (Non-MPO Funds)	Total Funding
						Current	Proposed	Current	Proposed	Current	Proposed	Current	Proposed			
Somerville and Medford	1570		Green Line Extension to College Avenue with Union Square Spur	\$49,131,200	МІ	\$49,131,200	\$49,131,200							\$49,131,200		\$49,131,20
Boston	606476	9	Roadway, Ceiling & Wall Reconstruction, New Jet Fans, and other Control Systems in Sumner Tunnel	\$126,544,931	МІ	\$22,115,687	\$22,115,687							\$22,115,687	\$104,429,244	\$126,544,93
Boston	606226	13	Reconstruction of Rutherford Avenue, from City Square to Sullivan Square	\$152,000,000	МІ	\$111,685,278	\$111,685,278		\$31,735,792					\$143,421,070	\$8,578,930	\$152,000,00
lewton and leedham	606635	14	Reconstruction of Highland Avenue, Needham Street & Charles River Bridge, from Webster Street to Route 9	\$29,601,436	МІ	\$17,405,937	\$17,405,937							\$17,405,937		\$17,405,93
Valpole	602261		Reconstruction on Route 1A (Main St.)	\$19,906,002	cs	\$19,906,002	\$19,906,002							\$19,906,002		\$19,906,00
Voburn	604996	7	Bridge Replacement, New Boston St. over MBTA	\$15,482,660	МІ	\$15,482,660	\$15,482,660							\$15,482,660		\$15,482,66
.ynn	609246	14	Reconstruction of Western Avenue (Route 107)	\$36,205,000	МІ				\$44,048,918					\$44,048,918		\$44,048,91
Natick	605313	13	Bridge Replacement, Route 27 (North Main St.) over Route 9 (Worcester St.) and Interchange Improvements	\$25,897,370	МІ				\$31,508,110					\$31,508,110		\$31,508,11
Somerville	607981	14	McGrath Boulevard	\$66,170,710	МІ				\$76,091,250		\$10,984,800			\$87,076,050		\$87,076,05
Bellingham	604862	10	Ramp Reconstruction and Relocation on I-495 at Route 126	\$22,000,000	МІ								\$42,853,800	\$42,853,800		\$42,853,80
Beverly	607727	7	Interchange Reconstruction at Route 128/Exit 19 at Brimbal Avenue	\$23,000,000	МІ								\$44,801,700			
Canton, Dedham, Norwood	87790	13	Interchange Improvements at I-93/I-95 Widening	\$202,206,000	МІ						\$214,187,100		\$135,968,257	\$350,155,357		\$350,155,35
Newton	609288	14	Traffic Signal and Safety Improvements at Interchange 17	\$14,000,000	МІ								\$27,270,600	\$27,270,600		\$27,270,60
Saugus	601513	10	Interchange Reconstruction at Walnut Street and Route 1 (Phase II)	\$19,851,100	МІ								\$38,142,100	\$38,142,100		\$38,142,10
Regionwide	N/A		Complete Streets Program		cs	\$229,652,050	\$229,652,050		\$275,076,124		\$337,757,852		\$453,978,581	\$1,296,464,607		\$1,296,464,60
Regionwide	N/A		Bike/Ped Program		В/Р	\$20,825,555	\$20,825,555		\$30,564,014		\$37,528,650		\$50,442,065	\$139,360,284		\$139,360,28
Regionwide	N/A		Intersection Improvement Program		INT	\$58,867,483	\$58,867,483		\$79,466,436		\$97,574,491		\$131,149,368	\$367,057,778		\$367,057,77
Regionwide	N/A		Community Transportation/Parking/Clean Air Mobility Program		CT/PK/CA	\$8,000,000	\$8,000,000		\$12,225,606		\$15,011,460		\$20,176,826	\$55,413,892		\$55,413,89
Regionwide	N/A		Transit Modernization Program		ТМ				\$30,564,014		\$37,528,650		\$50,442,065	\$118,534,729		\$118,534,72
						I						ı			1	
			Total Available Regional Highway Target Funds				\$533,165,850		\$611,280,276		\$750,573,005		\$1,008,841,291	\$2,903,860,422		
			Total Programmed Regional Highway Target Funds				\$533,165,850		\$611,280,264		\$750,573,003		\$995,225,362			
			Regional Highway Target Funds Available				\$0		\$12		\$2		\$13,615,929	\$13,615,943		
			Percentage of Funding Allocated				100%		100%		100%		99%	100%		
			Major Infrastructure				\$215,820,762		\$183,384,070		\$10,984,800		\$223,623,757	\$633,813,389	1	
			Complete Streets				\$229,652,050		\$275,076,124		\$337,757,852		\$453,978,581	\$1,296,464,607		
			Bicycle and Pedestrian				\$20,825,555		\$30,564,014		\$37,528,650		\$50,442,065	\$139,360,284	1	
			Intersection Improvement Program				\$58,867,483		\$79,466,436		\$97,574,491		\$131,149,368		1	
			Community Transportation				\$8,000,000		\$12,225,606		\$15,011,460		\$20,176,826	\$55,413,892	1	
			Transit Modernization				\$0		\$30,564,014		\$37,528,650		\$50,442,065	\$118,534,729		
			Unallocated Funds				\$0		\$0		\$0		\$13,615,929	\$13,615,929		
			Total				\$533,165,850		\$611,280,264		\$536,385,903		\$943,428,591	\$2,624,260,608		

40%

43%

11%

0%

30%

45%

5%

13% 2%

5%

0%

2%

63%

18%

24%

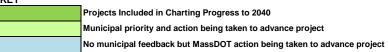
48%

5%

24%

49% 5% 14% 2%

5%



% Major Infrastructure

% Bicycle and Pedestrian


% Transit Modernization % Unallocated Funds

% Intersection Improvement Program
% Community Transportation

% Complete Streets

Scenario 4 - Projects in Current LRTP

Proponent(s)	TIP ID	LRTP Evaluation	Project Name	Current Cost	Investment Category	LRTP FFY Time (Projects ir	s 2020-24 band	LRTP FFY	's 2025-29 band	LRTP FF)	's 2030-34 band	LRTP FFYs 20	035-40 Timeband	MPO Funding	Other Funding (Non-MPO Funds)	Total Funding
						Current	Proposed	Current	Proposed	Current	Proposed	Current	Proposed			
Somerville and Medford	1570		Green Line Extension to College Avenue with Union Square Spur	\$49,131,200	МІ	\$49,131,200	\$49,131,200							\$49,131,200		\$49,131,200
Boston	606476	9	Roadway, Ceiling & Wall Reconstruction, New Jet Fans, and other Control Systems in Sumner Tunnel	\$126,544,931	МІ	\$22,115,687	\$22,115,687							\$22,115,687	\$104,429,244	\$126,544,931
Boston	606226	13	Reconstruction of Rutherford Avenue, from City Square to Sullivan Square	\$152,000,000	МІ	\$111,685,278	\$111,685,278		\$31,735,792					\$143,421,070	\$8,578,930	\$152,000,000
Newton and Needham	606635	14	Reconstruction of Highland Avenue, Needham Street & Charles River Bridge, from Webster Street to Route 9	\$29,601,436	МІ	\$17,405,937	\$17,405,937							\$17,405,937		\$17,405,937
Walpole	602261		Reconstruction on Route 1A (Main St.)	\$19,906,002	cs	\$19,906,002	\$19,906,002							\$19,906,002		\$19,906,002
Woburn	604996	7	Bridge Replacement, New Boston St. over MBTA	\$15,482,660	МІ	\$15,482,660	\$15,482,660							\$15,482,660		\$15,482,660
Natick	605313	13	Bridge Replacement, Route 27 (North Main St.) over Route 9 (Worcester St.) and Interchange Improvements	\$25,897,370	МІ				\$31,508,110					\$31,508,110		\$31,508,110
Lexington	604619	14	Route 4/225 (Bedford Street) and Hartwell Avenue	\$30,557,000	МІ						\$48,922,700			\$48,922,700		\$48,922,700
Framingham	606109	12	Intersection Improvements at Route 126 & Route 135/MBTA & CSX Railroad	\$115,000,000	МІ						\$165,264,400		\$18,854,300	\$184,118,700		\$184,118,700
Somerville	607981	14	McGrath Boulevard	\$66,170,710	МІ				\$76,091,250		\$10,984,800			\$87,076,050		\$87,076,050
Lynn	609246	14	Reconstruction of Western Avenue (Route 107)	\$36,205,000	MI/CS				\$44,048,918					\$44,048,918		\$44,048,918
Regionwide	N/A		Complete Streets Program		cs	\$229,652,050	\$229,652,050		\$275,076,124		\$337,757,852		\$453,978,581	\$1,296,464,607		\$1,296,464,607
Regionwide	N/A		Bike/Ped Program		В/Р	\$20,825,555	\$20,825,555		\$30,564,014		\$37,528,650		\$50,442,065	\$139,360,284		\$139,360,284
Regionwide	N/A		Intersection Improvement Program		INT	\$58,867,483	\$58,867,483		\$79,466,436		\$97,574,491		\$131,149,368	\$367,057,778		\$367,057,778
Regionwide	N/A		Community Transportation/Parking/Clean Air Mobility Program		CT/PK/CA	\$8,000,000	\$8,000,000		\$12,225,606		\$15,011,460		\$20,176,826	\$55,413,892		\$55,413,892
Regionwide	N/A		Transit Modernization Program		ТМ				\$30,564,014		\$37,528,650		\$50,442,065	\$118,534,729		\$118,534,729
Unprogrammed Projects																
Everett	Pre-PRC	16	Sweetser Circle (Route 16 and Route 99) (estimated cost)	\$22,000,000	МІ											
Arlington/ Cambridge	Pre-PRC	14	Routes 2A/16 (estimated cost)	\$14,000,000	МІ											
Newton	609288	14	Traffic Signal and Safety Improvements at Interchange 17	\$14,000,000	МІ											
Canton/Dedham/ Norwood	87790	13	Interchange Improvements at I-93/I-95 and Widening	\$202,205,994	МІ											
Woburn/Reading/ Stoneham/ Wakefield	605605	13	I-93/I-95 Interchange	\$276,708,768	МІ											
Salem	5399	11	Reconstruction of Bridge Street	\$24,810,210	МІ											
Bellingham	604862	10	Ramp Reconstruction and Relocation on I-495 at Route 126	\$22,000,000	МІ											
Boston	608807	10	Cypher Street Extension (estimated cost)	\$9,700,000	МІ											
Concord	602091	9	Improvements and Upgrades to Concord Rotary	\$103,931,250	МІ											
Woburn	Pre-PRC	9	Bridge Replacement, Washington Street over I-95	\$12,200,000	МІ											
KEY		-				·		<u> </u>		·	·	·				



Scenario 4 - Projects in Current I RTP

					2ce	nario 4 ·	- Projec	cts in Ci	urrent Li	RIP					
Proponent(s)	TIP ID	LRTP Evaluation	Project Name	Current Cost	Cost Cotogony		s 2020-24 and Draft TIP)		Ys 2025-29 eband		/s 2030-34 band	LRTP FFYs 2035-40 Timeband		MPO Funding Other Funding (Non-MPO Fund	
						Current	Proposed	Current	Proposed	Current	Proposed	Current	Proposed		
Boston	Pre-PRC	8	New Summer Street North/South Connector to Northern Avenue/Haul Road/Drydock Avenue (estimated cost)	\$9,700,000	МІ										
Beverly	607727	7	Interchange Reconstruction at Route 128/Exit 19 at Brimbal Avenue	\$23,000,000	МІ										
Malden/Revere/ Saugus	605012	15	Widening of Route 1	\$172,500,000	МІ										
Saugus	601513	10	Interchange Reconstruction at Walnut Street and Route 1 ((Phase II)	\$19,851,100	MI										
Peabody	604638	9	Route 128 Improvements	\$24,031,400	МІ										
Hudson/ Marlborough	603345	7	I-290/I-495 Reconstruction and Bridge Replacement	\$125,000,000	МІ										
Everett			Silver Line to Everett		МІ										
Somerville/ Medford	d		Green Line to Route 16		МІ										
Regionwide			Rail Vision Implementation		МІ										
Boston			Red Line/Blue Line Connector		МІ										
			Total Available Regional Highway Target Funds				\$533,165,850		\$611,280,276		\$750,573,005		\$1,008,841,291	\$2,903,860,422	
			Total Programmed Regional Highway Target Funds				\$533,165,850		\$611,280,264		\$750,573,003		\$725,043,205	\$2,620,062,322	
			Regional Highway Target Funds Available				\$0		\$12		\$2	2	\$283,798,086	\$283,798,100	
			Percentage of Funding Allocated				100%		100%		100%		72%	90%	
			Major Infrastructure				\$215,820,762		\$139,335,152		\$225,171,900)	\$725,043,205	\$1,305,371,019	
			Complete Streets				\$229,652,050		\$275,076,124		\$337,757,852		\$453,978,581		
			Bicycle and Pedestrian				\$20,825,555		\$30,564,014		\$37,528,650)	\$50,442,065	\$139,360,284	
			Intersection Improvement Program				\$58,867,483		\$79,466,436		\$97,574,491		\$131,149,368	\$367,057,778	
			Community Transportation				\$8,000,000		\$12,225,606		\$15,011,460)	\$20,176,826	\$55,413,892	
			Transit Modernization				\$0		\$30,564,014		\$37,528,650)	\$50,442,065	\$118,534,729	
			Unallocated Funds				\$0		\$0		\$0		\$283,798,086		
			Total				\$533,165,850		\$567,231,346		\$750,573,003	5	\$1,715,030,196	\$3,566,000,395	
			% Major Infrastructure				40%		25%		30%		42%	37%	
			% Complete Streets			-	43%		48%		45%		26%		
			% Bicycle and Pedestrian				4%		5%		5%		3%		
			% Intersection Improvement Program				11%		14%		13%		8%		
			% Community Transportation				2%		2%		2%		1%		
	% Transit Modernization					0%		5%		5%		3%	3%		
			% Unallocated Funds				0%		0%		0%		17%	8%	
			0/ T-4-1				4000/		4000/		4000/		4000/	المعمدا	

100%

100%

100%



% Total

100%

100%