# MAPC Project Updates

David Loutzenheiser, Travis Pollack, and Kasia Hart, MAPC February 7, 2019



# REGIONAL TRAIL PLANNING

## LandLine Regional Greenway Vision

- 1500 mile network of greenways and foot trails
- Connecting 72% of the MAPC population within ½ mi



#### **ENTIRE MAPC REGION**

913 MILES TOTAL

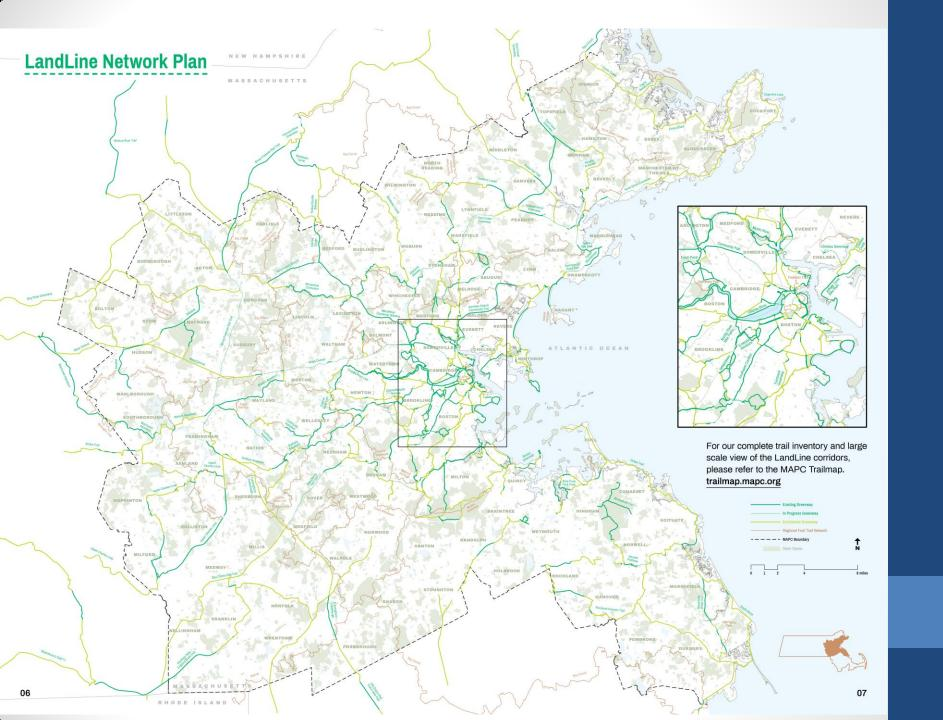
36% 9% 55%
325 MILES 82 MILES 506 MILES

EXISTING IN CONSTRUCTION

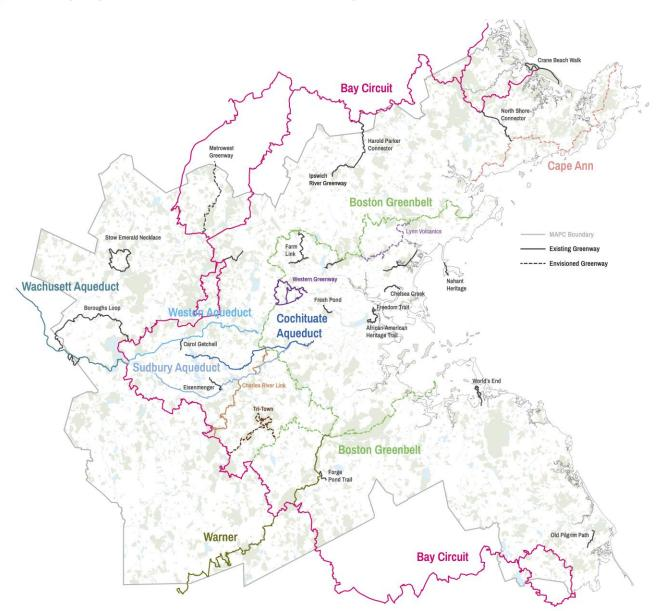
EXISTING
IN CONSTRUCTION
PROPOSED



PROPOSED



# Foot Trail Vision

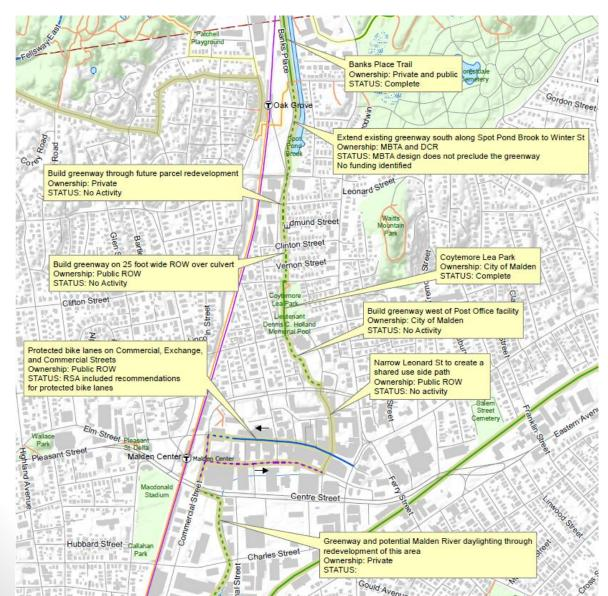


# Spot Pond Brook Greenway

- Greenway concept that extends north from the Malden river through downtown Malden to Oak Grove and into Melrose
- Follows the alignment of the buried Spot Pond Brook
- 2 completed segments
- 8 TBD
- 1 segment under discussion with the MBTA at Oak Grove



# Spot Pond Brook Greenway





# Spot Pond Brook Greenway









# **Aqueduct Trails**

- 68 Mile network of 4 aqueducts
- Partnership with the MWRA and 12 municipalities



# **Aqueduct Trails**



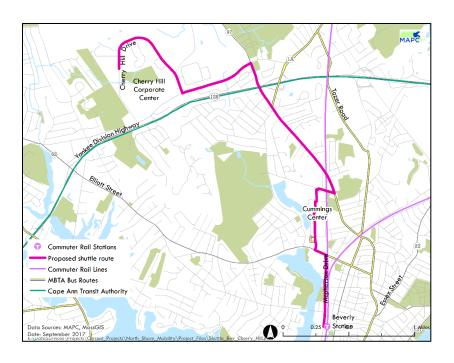






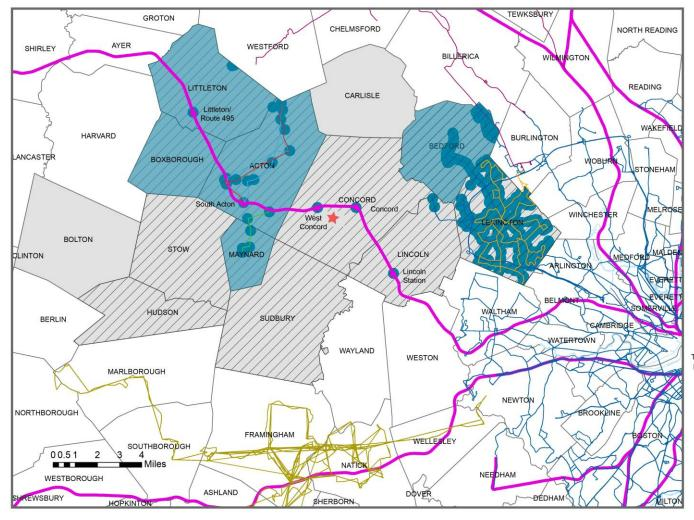


## North Shore Shuttle Pilot



- E and R grant awarded in 2018 to MAPC
- MAPC/ N Shore TMA Memorandum of Agreement
- Outreach to and agreements with businesses
- Procurement of shuttle operator
- One year pilot





### Transit Coverage MAGIC Subregion

Weekday 8AM Coverage

#### Legend

Emerson Hospital

Dial-A-Ride Service

Age Restricted,
Dial-A-Ride Service

Fixed RouteTransit

Lexpress Bus Routes

MetroWest RTA Routes

MBTA Bus Routes

MBTA Commuter Rail

MAGIC Towns

MA Towns

Ocean

The information depicted on this map is for planning purposes only. It is not adequate for legal boundary definition, regulatory interpretation, or parcel-level

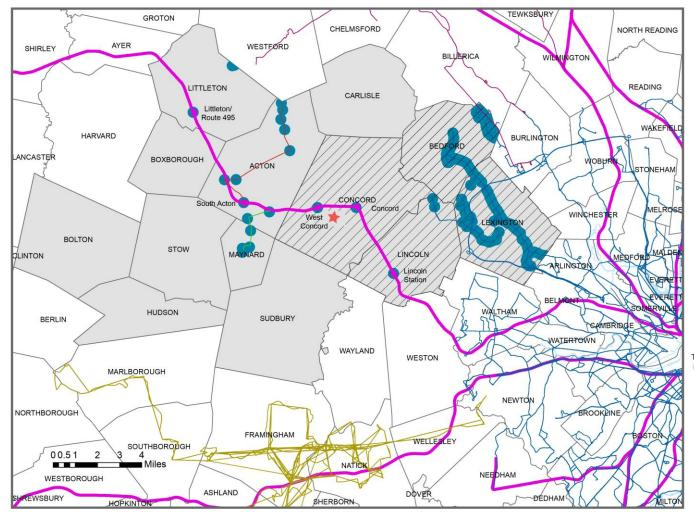
Produced by: Metropolitan Area Planning Council 60 Temple Place, Boston, MA 02111 (617) 933-0700

Data Sources: MAPC, MassGIS, MassDOT

February 2019







## Transit Coverage MAGIC Subregion

Weekday 7PM Coverage

#### Legend

**Emerson Hospital** 

D

Dial-A-Ride Service

Age Restricted, Dial-A-Ride Service

Fixed RouteTransit

Lexpress Bus Routes

MetroWest RTA Routes
MBTA Bus Routes

MBTA Commuter Rail

MAGIC Towns

MA Towns

Ocean

The information depicted on this map is for planning purposes only. It is not adequate for legal boundary definition, regulatory interpretation, or parcel-level analyses.

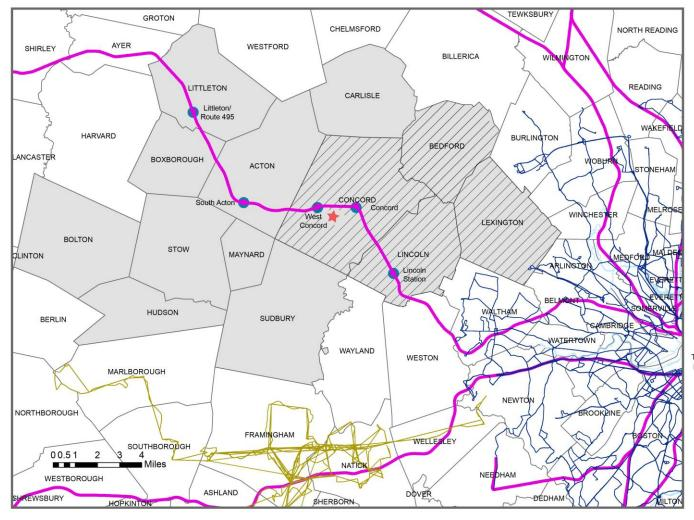
> Produced by: Metropolitan Area Planning Council 60 Temple Place, Boston, MA 02111 (617) 933-0700

Data Sources: MAPC, MassGIS, MassDOT

February 2019







## Transit Coverage MAGIC Subregion

Saturday Coverage

#### Legend

Emerson Hospital

Dial-A-Ride Service

Age Restricted,
Dial-A-Ride Service

Fixed RouteTransit

Lexpress Bus Routes

MetroWest RTA Routes

MBTA Bus Routes

MBTA Commuter Rail

MAGIC Towns

MA Towns

Ocean

The information depicted on this map is for planning purposes only. It is not adequate for legal boundary definition, regulatory interpretation, or parcel-level analyses.

> Produced by: Metropolitan Area Planning Council 60 Temple Place, Boston, MA 02111 (617) 933-0700

Data Sources: MAPC, MassGIS, MassDOT

February 2019





## Possible Solutions

#### **Ride Hail Partnerships**

- Taxis, Uber, Lyft
- Low capital
- Successful best practices in MA (MAPC Ride-Hail Partnerships Forum, Sept. 2018)
- Concerns:
  - Data sharing
  - Driver recruitment
  - Equity
  - Few shared rides

#### Microtransit

- On-demand, dynamic public transit via advanced software
- Successful best practices in US
- Fully accessible, equitable transit option
- Shared rides priority
- Public model, public data
- MAPC RFI on Microtransit (Jan/Feb 2019)
- Concerns:
  - New business model
  - Fewer rural best practices
  - Usually small geography
  - Additional operating costs

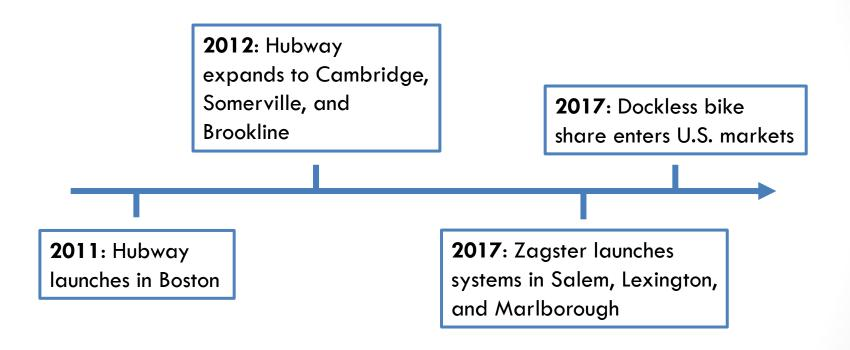
"Mobility as a Service"

 Public transit and ride-hail options on a single app, single point of payment






## History of Bike Share in Metro Boston






## MAPC's Role

- With initial support from the Boston MPO, MAPC has long played a role coordinating the Hubway system
- Heard significant interest in dockless bike share from inner suburban communities
- Wanted to ensure a coordinated regional effort



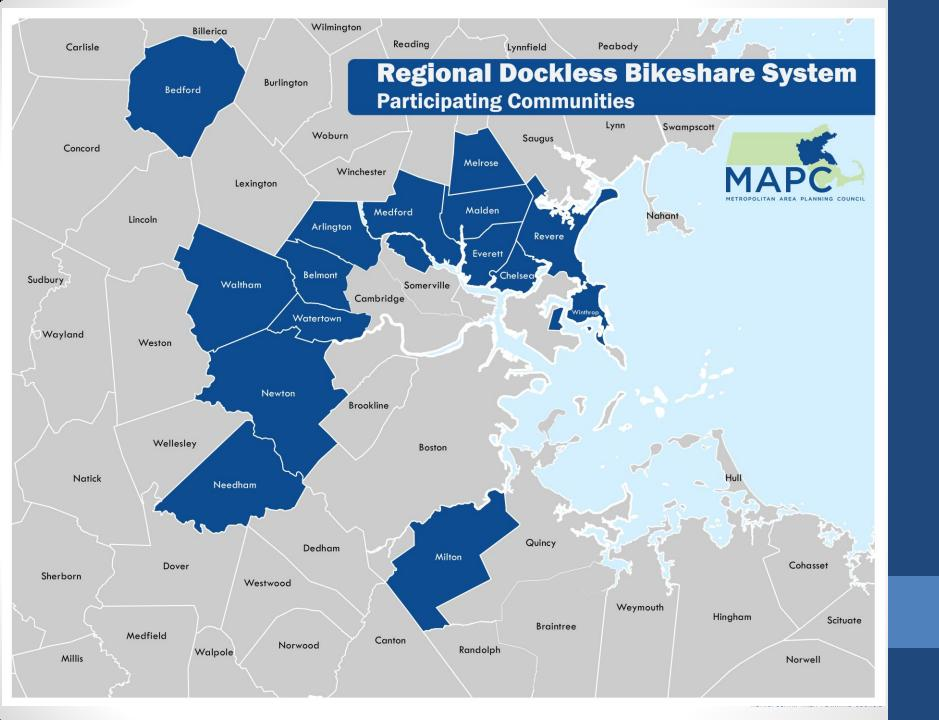
# **Key Issues**

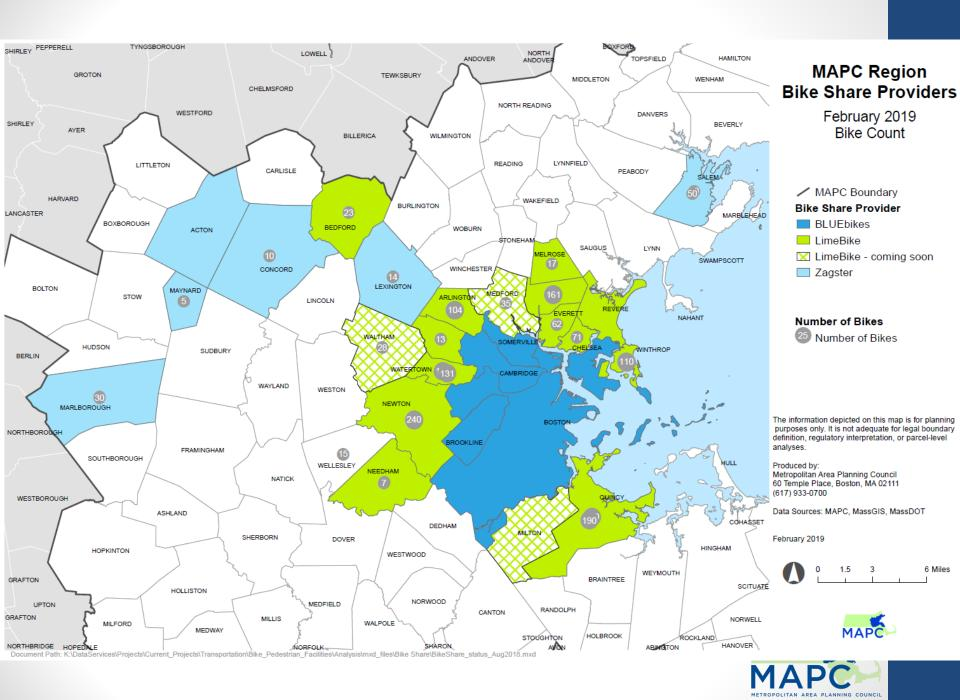


Source: curbed.com

- Parking and rebalancing standards
- Data sharing and security
- Equity
- Coordination with nonparticipating communities







# **Preliminary Data**



Source: Wicked Local Bedford

- 12 of 15 communities have launched
- Around 1,800 pedal bikes and 200 electric assist bikes on the ground
- In total, nearly 300,000 trips taken
- Over 50,000 riders
- Over 200,000 miles ridden to date



## **Shared Electric Scooters**



Source: Bloomberg

- First shared electric scooter system in U.S. launched in March 2018,
- Bike share companies expanding fleets to include scooters
- Regulatory and operational challenges
- Working with Boston,
   Cambridge, Brookline, and
   Somerville to explore
   regional permitting/licensing
   options



# Shared Mobility Opportunities

- Expand access to cycling and encourage active modes of transportation
- Potential to realize mode shift and strengthen first mile/last mile connections to transit
- Collect data to inform future infrastructure investments and encourage reconsideration of how curb space is allocated
- Promote transportation choice and support urban car-free livability



# Thank you!

